San Bernardino Associated Governments

Countywide Habitat Preservation/Conservation Framework Study

For the Environment Element Group September 24, 2014

BOW - SPACE COM _ P. AND _



PURPOSE

- SANBAG lead on Countywide Preservation/Conservation Framework Study
- SANBAG contracted with Dudek
- Emphasis of Scope of Work:
 - Exploring more comprehensive approaches to conservation is project-by-project best?
 - Desired outcome a framework and principles that define path forward
 - Scope does not assume specific mechanisms
 - Goal is a sustainable environment that can support expected population and economic growth

PURPOSE

- Dudek to conduct Study:
 - Documentation of Existing and Past Efforts
 - Identification of Data Gaps
 - Evaluate potential areas for conservation efforts
 - Subarea evaluations
 - Create conservation/preservation principles
 - Provide next steps analysis

WHAT IT IS; WHAT ITS NOT

WHAT THIS STUDY INCLUDES:

- Documentation of existing conservation efforts
- Unbiased evaluation of existing data
- Data gap analysis
- Evaluation of listed species demographics
- Identification of potential sub areas

WHAT THIS STUDY DOES NOT INCLUDE:

- Creating a Habitat Conservation Plan
- Providing analysis of Covered Activities
- Identifying lands to be set aside for conservation/preservation
- Evaluating each city, town or agency for lands to be set aside



WHAT WE HAVE COMPLETED

Data Collection

- Collected surveys from LAFCO, PDTF, EE Group
- Gathered GIS Data on existing conservation areas and other conservation-related info
- Compiled an Inventory on collected GIS information
- Compiled a GIS Database
- Collected SCAG Information

Meetings

- Conducted 12 separate meetings/conference calls
- Compiled a Meeting Summary
- Sub Area Analysis
- Drafted Principles

DATA COLLECTION

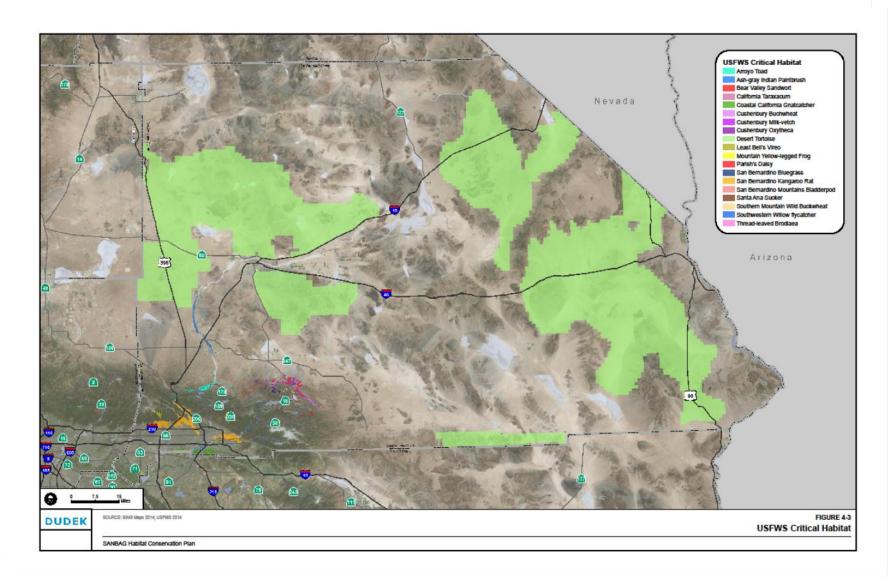
Data Sources

- Cities, Towns
- County Departments
- Infrastructure Entities
- Environmental Groups/Resource Conservation Districts
- Regulatory Agencies
- BLM & Forest Service
- Others

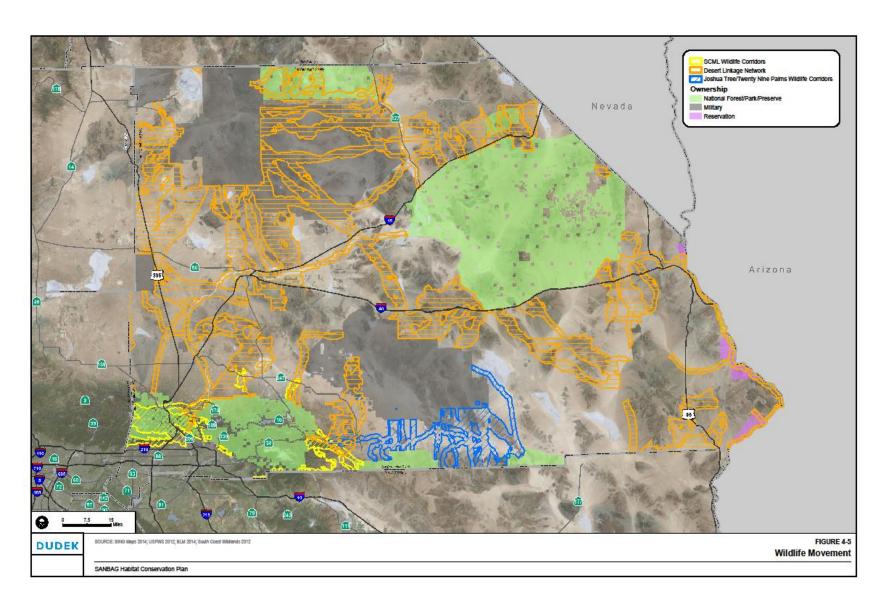
DATA COLLECTION

- Data Categories Collected (See Workbook)
 - Existing HCP info
 - Areas of existing conservation lands (easements, fee title)
 - Areas of open spaces
 - Wildlife movement data
 - Hillside Ordinances
 - General Plan/Land Use Data
 - Planned large developments

Critical Habitat Designations



Wildlife Movement





MEETINGS SUMMARY

L	L .			L.	L
Entity	Category	Contact Person	In person Mtg	Phone	Email
Addition	Clari.	Adams de Adams	5 /24 /20	14760 246 2200 V2004	and a section of the delegation of the section of t
Adelanto	City	Mark de Manincor		14760-246-2300 X3001	mdemanincor@ci.adelanto.ca.us
Barstow	City	Jennifer Riley		14 760-255-5153	iriley@barstowca.org
Big Bear Lake	City	Jim Miller	5/21/20	14 909-633-2391	jmiller@citybigbearlake.com
Chino	City				
Chino Hills	City	Joann Lombardo	6/3/2014 by Phone	909 364 2741	ilombardo@chinohills.org
Colton	City	Mark Tomich		14909-370-5185	mtomich@ci.colton.ca.us
Fontana	City	Shannon Casey	5/29/20	14909-350-7608	scasey@fontana.org
Grand Terrace	City				
Hesperia	City	David Reno	6/2/2014 by phone	760-947-1253	dreno@cityofhesperia.us
Highland	City	Larry (Lawrence) Mainez	5/28/20	14909-864-6861	Imainez@cityofhighland.org
Loma Linda	City				
Montclair	City				
Needles	City				
Ontario	City	Richard Ayala	5/29/20	14909-395-2421	rayala@ontario.ca.us
Rancho Cucamonga	City	Tom Grahn	5/29/20	14909-477-2750	tom.grahn@citvofrc.us
Redlands	City	Kalani Paitoa		14909-987-7555	knaitoa@cityofredlands.org
Rialto	City		-, -, -,		
San Bernardino	City				
Twentynine Palms	City				
Upland	City				
Victorville	City	Michael Szarzynski	F /21/20	14760-955-5135	mszarzynski@ci.victorville.ca.us
				14 909-797-2489	
Yucaipa	City	Joe Lambert	5/28/20	14909-797-2489	ilambert@yucapia.org
Apple Valley	Town	Lori Lamson	5/21/20	14760-240-7000 X7204	llamson@applevalley.org
Yucca Valley	Town	Shane Stueckle	5/21/20		sstueckle@yucca-valley.org
County Land Use Services	County	Gia Kim		14909-252-5105	gia.kim@lus.sbcounty.gov
County Land Use Services	County	Terri Rahhal		14909-387-4518	terri rahhal@lus shounty.gov
County Land Use Services	County	George Kenline		14909-387-4318	terra unital (and and and and and and and and and and
•				14909-387-4105 14909-252-5105	george.kenline@lus.sbcounty.gov
County Land Use Services	County	Tom Hudson	5/29/20	14909-252-5105	tom.hudson@lus.sbcounty.gov
County Public Works - Transportation	County	Menat Mikhail	5/29/20	14909-387-7940	mmikhail@dpw.sbcountv.gov
County Public Works County Public Works	County	Gerry Newcombe		14909-387-7906	enewcombe@dnw.shcounty.gov
County Public Works	i '	Kevin Blakeslee		14909-387-7919	and the second s
	County			14909-387-5967	kblakeslee@dpw.sbcounty.gov
County Special Districts	County	Jeff Rigney	5/29/20	14909-387-5967	irigney@sbcounty.sdd.gov
SCE	Infrastructure				
So Cal Gas	Infrastructure	Justin Meyer	7/16/14 by Phone	714-634-5015	
San Bernardino Valley Water Conservation District	Infrastructure	Daniel Cozad	7/24/20	14909-793-2503	dcozad@sbvwcd.com
San Bernardino Valley Municpal Water District	Infrastructure	Douglas Headrick		14909-387-9226	douglash@sbvmwd.com
US FWS	Regulatory	Karin Cleary-Rose	6/11/20		karin_cleary-rose@usfws.gov
CDFW	Regulatory	Leslie MacNair	6/11/20	14	Imacnair@dfg.gov
вьм	Federal Governemnt	Terri Raml, Russell Schofield	8/6/2014 by Phone	951-697-5203	traml@blm.gov
US Forest Service	Federal Governemnt	Scott Eliason	5/27/2014 by phone	909-382-2830	seliason@fs.fed.us
Inland Empire Resource Conservation District	RCD	Mandy Parkes	8/19/20	14	mparkes@iercd.org



- There are some HCPs already underway or being prepared
- Some jurisdictions do not see major need for largescale ESA permitting based on their development plans
- A number of jurisdictions have Hillside Ordinances that will in effect create conservation areas
- A number of jurisdictions, including County, have General Plan policies that call for setting aside open space

- ■The "edge" cities like Highland and Yucaipa, have large-scale development projects that are setting aside open space as part of the entitlement process
- Some jurisdictions prefer using existing conservationentities such as the IERCD
- Some High Desert jurisdictions had bad experiences before, not interested in repeating them
- **CSA** 120 is an interesting case study

- Wildlife Agencies want to see connected and comprehensive approach to conservation in County
- DRECP will create framework for future ESA permitting processes that could help jurisdictions in the future
- The County has proactively approached their ESA permitting needs by starting the programmatic permitting process with Regulatory Agencies
- County does not have large-scale transportation projects that would need ESA permits

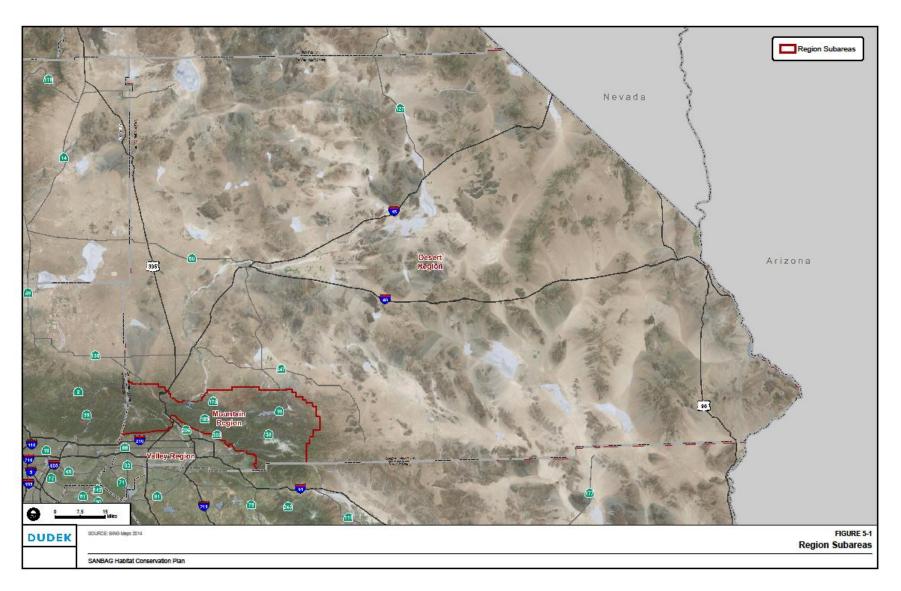
- There are lands already conserved in County
- There are areas that can be looked at more closely for protection in the "urban areas"
- Good models for how conservation planning is and has worked in County
- Long term management of conservation lands needs to be looked at
- Agencies prefer comprehensive solutions vs. individual solutions

SUB AREA ANALYSIS

Potential Sub Area Approaches

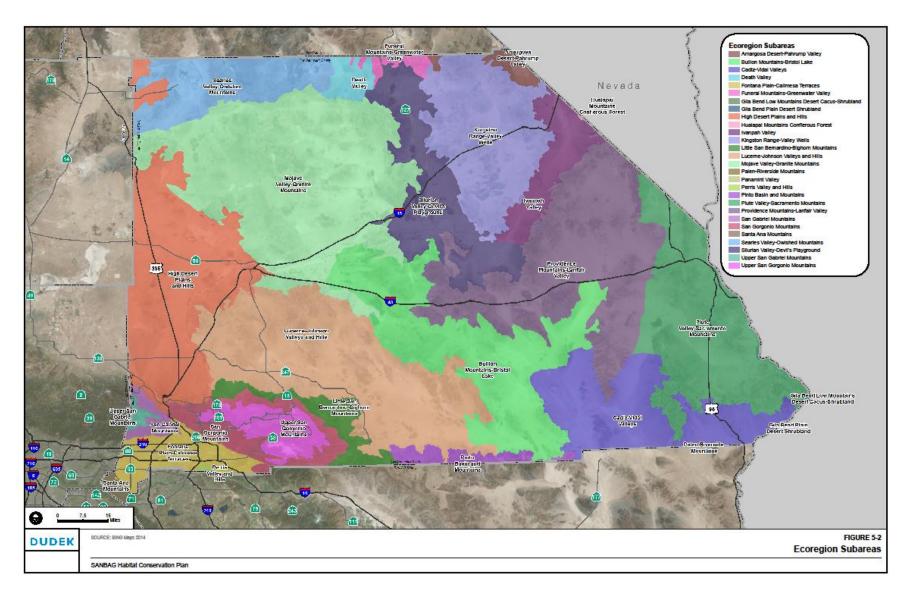
- Biogeographic
 - Regions (i.e. Valley, Mountains, Desert)
 - Ecoregions (i.e USDA ecoregions San Gorgonio Mtns, San Gabriel Mtns)
- Hydrologic
 - Watersheds
- Jurisdictional
 - Cities, Towns, County
- Criteria for Evaluation
 - Usefulness
 - Practicality

Regions

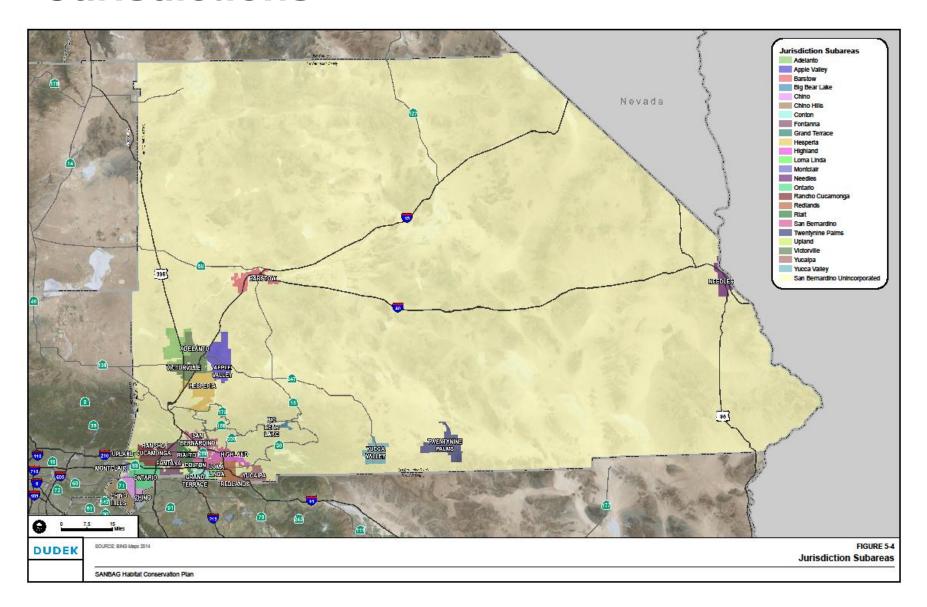




Ecoregions

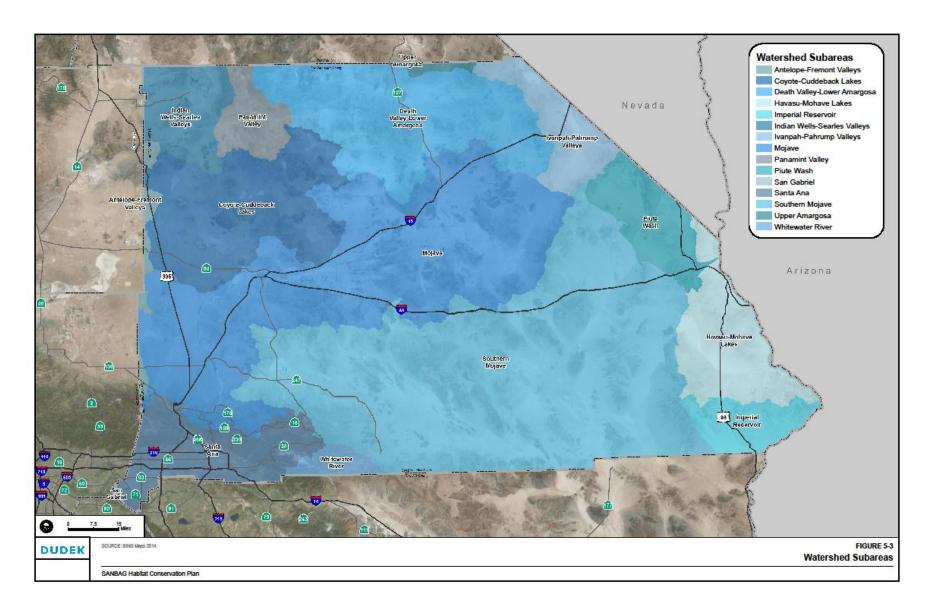


Jurisdictions





Watersheds



SUB AREA ANALYSIS

- Subareas by Regions is favorable
 - Regions are logical geographic units that reflect landscapelevel biogeographic and physical zones
 - Regions were used as structural/organizational unit for San Bernardino County General Plan
 - Regions generally align with coarse-level land ownership and ownership and use patterns
 - Regions have manageable number of geographic units
 - Regions will have similar habitats and species
- Hybrids of Regional Subareas
 - Eco-regions
 - Regional-jurisdictional

DRAFT POLICY PRINCIPLES

Principle 1: Increase certainty for both the preservation/conservation of habitat as well as for land development and infrastructure permitting.

Principle 2: Recognize that San Bernardino County needs to have a growing economy to be able to afford the acquisition and ongoing management of habitat. Conservation efforts should complement the managed growth, economic development and population growth anticipated by SCAG.

Principle 3: Institutional structures to promote habitat acquisition and management should be designed to leverage private funding, easements, public funding, and other mechanisms to maximize the protection of habitat and associated species.

Principle 4: Conservation planning efforts should be led by an institutional structure that can provide champions to keep the process moving in a transparent, productive and timely manner.

DRAFT POLICY PRINCIPLES

Principle 5: Recognize that participating in a more comprehensive approach to conservation planning will be voluntary, but that participating in the more comprehensive approach will provide benefits for most of those participating.

Principle 6: Leverage existing conservation efforts.

Principle 7: Match potential tools for conservation with unique conservation and development needs within specific sub areas.

Principle 8: Consider conservation planning strategies that go outside the County boundaries if needed.

DRAFT BIOLOGICAL PRINCIPLES

Principle 9. Recognize San Bernardino County is biologically diverse.

Principle 10. Invest in the Science of Conservation Planning.

Principle 11. The identification of conservation areas should incorporate scientifically-accepted tenets of conservation biology.

Principle 12: Consider species that are listed as well as those that may be listed in the future.

Principle 13: Identify mechanism for long term, sustainable, management and monitoring.

Principle 14: Balance public access with conservation needs.

Principle 15. Conservation objectives in San Bernardino County can be achieved through a variety of conservation strategies.

PROPOSED SCHEDULE

Apr-14 May-14 Jun-14 Jul-14 Aug-14 Sep-14 Oct-14 Nov-14 Dec-14 Jan-15

Task 1: Project Kickoff & Initiation

Task 2: Data
Gathering/Conservation
Analysis

Task 3: Establish Subareas

Task 4: Establish
Conservation Principles

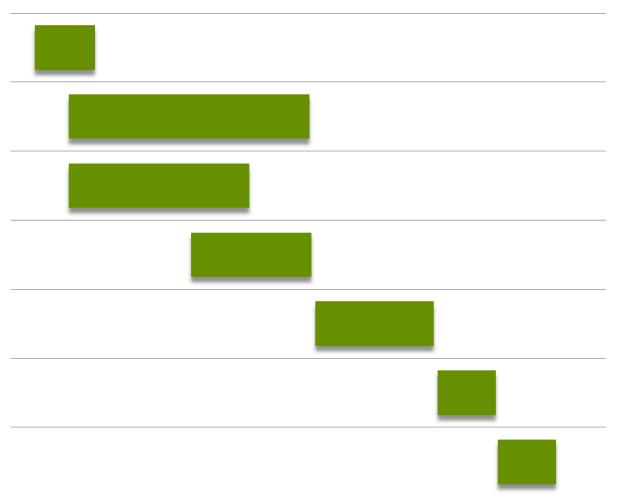
Task 5: Next Steps

Task 6: Draft Study Results

Report

Task 6: Final Study Results

Report



NEXT STEPS

- Dudek to gather GIS data from SCAG and evaluate
- Consider discussion today
- Finalize Principles and rest of analysis
- Prepare Draft Report
- EE Group review November 2014

Questions?

Questions