

GLOBAL GEO-ENGINEERING, INC.

September 13, 2019 Project 8273-06

RDS Partners, Inc. 3857 Birch Street, #711 Newport Beach, California 92660

Attention:

Mr. Ed Horowitz

Subject:

Feasibility of On-Site Sewage Disposal System

Proposed Seepage Pits for the Senior Housing

13225 Serenity Trail Chino, California

Reference:

EnGEN Corporation - Updated Geotechnical Report, Summerland Senior Living

Facility, 13225 Serenity Trail, Chino, California APN: 1023-011-051, Project

Number 4219GFS dated August 15, 2017

Dear Mr. Horowitz:

1. INTRODUCTION

- a) As requested, we have conducted a feasibility study for the on-site sewage disposal system for the proposed senior housing development at the subject site located in Chino area of the San Bernardino County, California.
- b) A geotechnical study was conducted by EnGEN Corporation in 2015 and 2017. A total of six test pits were excavated in 2015 to depth ranging from 10 to 20 feet. In 2017, five borings were drilled to depths ranging from 5 (terminated due to refusal) to 51.5 feet. Approximately 1 to 35 feet of undocumented fill soils, likely placed during the grading for the Serenity Trail and State Highway 71, were encountered in the excavations underlain by alluvium and SANDSTONE bedrock. Perched water conditions were encountered in two borings drilled along the southwest property line at depth of 34 and 43 feet below grade.
- c) The purpose of our geotechnical services was to conduct percolation testing to determine the feasibility of on-site sewage disposal system consisting of seepage pits. Testing was conducted in accordance with Onsite Wastewater Treatment System Soil Percolation(PERC) Test Report Standards: Suitability of Lots and Soils for Use of Leachlines or Seepage Pits by San Bernardino County Public Health.

RDS Partners, Inc. September 12, 2019 Project 8273-06 Page 2

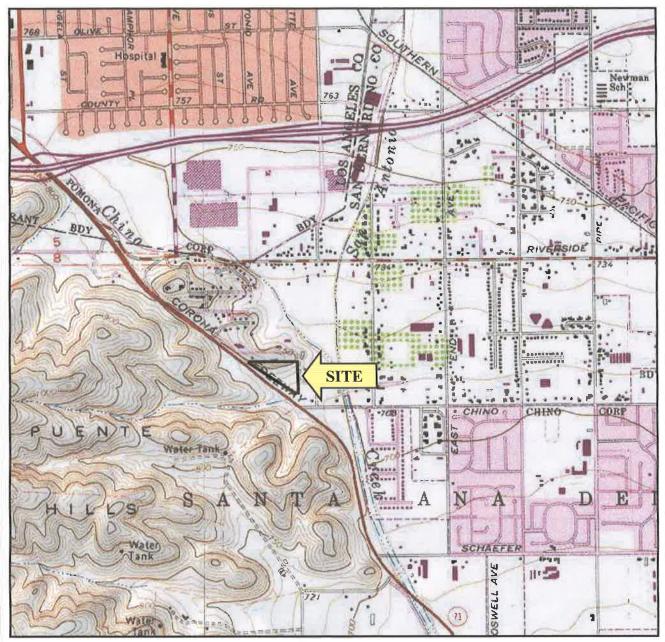
d) The proposed development will consist of 110-unit senior housing. It should be noted that the test report standards does not have any specific requirements for a large scale senior housing.

2. PERCOLATION STUDY

- 2.1 The subject triangular-shaped property is located northeast of Serenity Trail, just north of Chino Avenue in the city of Chino, California. The approximate site location is shown on the *Location Map, Figure 1*.
- 2.2 The proposed development will include a multi-story senior living facility consisting of 110 units. The owner would like to construct on-site sewage system consisting of seepage pits.
- 2.3 In August 27, 2019, we excavated one 8-inch exploratory boring (P-1) to a depth of 45 feet below ground surface for groundwater monitoring. Perched ground water was encountered at 27 feet below grade. Additionally four 8-inch diameter borings drilled to depths ranging from 30 to 40 feet below grade. Borings P-2, P-4 and P-5 were backfilled to 20, 25 and 24.6 feet, respectively, to conduct percolation testing. The *Logs of Borings* are included as *Figures 2* through 6.
- 2.4 The percolation test borings were thoroughly pre-soaked 24 hours prior to the percolation testing. After the pre-soaking period, the hole was filled with clear water 3 feet below the existing ground (proposed cap level) with a 1½-inch diameter hose for the percolation testing.
- 2.5 Test method used was the drop method. At every half an hour a drop in the water level was measured. After the readings were taken, the borings were backfilled to 3 feet below grade. The measurements continued for until a last three reading showed consistent drops. The measured drops in water level at the end of every 30-minute period are presented below:

30-Minute Reading	P-2	P-3	P-4	P-5
	20 feet deep	38.5 feet deep	25 feet deep	24.6 feet deep
1	87	48	94	19
2	86	48	94	14
3	86	45	96	14
4	86	44	96	13
5	86	43	96	2
6	85	43	95	12
7	85	42	95	11
8	85	42	95	11
9	84	42	95	12
10	84	42	95	11

LOCATION MAP



BASE MAP: USGS 7.5-Minute Topographic Map, Ontario Quadrangle, 1981







GLOBAL GEO-ENGINEERING, INC.

GEOLOGIC AND SOILS ENGINEERING IRVINE, CALIFORNIA

13225 Serenity Trail Chino, California

Date: September 2019

Figure No:

Project No. 8273-06

1

			gineeri alifornia technical E) .	LO	G OF TE	ST PIT P-1	Drilling Meth Sampling M Hammer We Hammer Dr	ethod SPT eight (lbs) 3 140	
Get		13225 Ser Chino, C	enity Trail alifornia	Ingiliee is		Date Logged By Diameter of Drilling Con Drilling Rig	Boring 8	ugust 27, 2019 BY " cal Pac imited Access			
		Project:	8273-06					Sample Type		Water Levels	
Depth in Feet	Sample	Field Moisture % Dry Weight	Dry Density Ib./cubic ft.	Relative Compaction	Water Level	nscs	GRAPHIC	Ring Bulk	PEOOL	▼ Groundwater Encountered ▼ Seepage Encountered	
De	Sa	Fie %	다 사임 (기의	ag.	8	sn	<u>R</u>		DESCR	RIPTION	
0-						ML/CL		soft to medium stiff		live brown, slightly moist to moist,	
5						CL				FILL	
109-12-2019 C:/Program Files (x86) imtech2014 (v86) imtec				N=23	•	CL		Silty CLAY: olive brown stringers		dium stiff to stiff with caliche	
SOLATO SOLATO											
317-21-60 31-21-21										Figure 2.1	

11		Geo-Er Irvine, C			- 1	LO	G OF TE	EST PIT P-1	Drilling Method: Hollow Stem Sampling Method: SPT Hammer Weight (ibs): 140 Hammer Drop (in): 30	
G	eologi	Chino, C	renity Trail California			Date Logged By Diameter of Drilling Con Drilling Rig	f Boring : I npany : 0	August 27, 2019 (BY 3" Cal Pac Limited Access	Hamiler Di	ορ (ιιι) 30
-	Ť	Project:	8273-06					Canada Tima		Water Levels
Depth in Feet	Sample	Field Moisture % Dry Weight	Dry Density Ib./cubic ft.	Relative Compaction	Water Level	nscs	GRAPHIC	Sample Type Ring Bulk	DESCR	▼ Groundwater Encountered ▼ Seepage Encountered
25				N=4		CL				
35 40 45 45 45 45 45 45 45 45 45 45 45 45 45						SS/SL		Bottom of Test Pit at 4 Notes. 1. 3 inch perforated pi	YOR 15 feet: pe and grave	BA MEMBER PUENTE FORMATION el installed for groundwater feet; Static water level measured
50 SLOZ-ZI-60										Figure 2.2

	Glok	bal C	Geo-En Irvine, C	gineeri alifornia	ng, Ind	> .	LO	G OF TE	ST PIT P-2	Drilling Meth Sampling M Hammer We	
	Geo		s and Geo 13225 Ser Chino, C	enity Trail alifornia	Engineers		Date Logged By Diameter of Drilling Con Drilling Rig	: Kl Boring : 8' npany : C		Hammer Dr	op (in) 30
1			Project:	8273-06							
	Depth in Feet	Sample	Field Moisture % Dry Weight	Dry Density lb./cubic ft.	Relative Compaction	Water Level	nscs	GRAPHIC	Sample Type Ring Bulk	DESCR	Water Levels _▼ Groundwater Encountered _▽ Seepage Encountered
ł	0-	o)	ш.»	ㅁ꼳	IL.	>					
	5—						ML/CL		Clayey SILT/Silty CLAY stiff	f: greyish bro	own, slightly moist, soft to medium
	2-								Silty CLAY: dark yellow	v brown, sligt	ntly moist to moist, medium stiff
DS, Serenity Trail P-2.1 bor	10-						CL		@10' moist		
96 - RI	45							////			ALLUVIUM
09-12-2019 CMProgram Files (x86)/Intech2014\temp\Boring Logs 2002 Editon\8273-06 - RDS, Serenity Trail P-2.1 bor	15— - - 20— - - - -						SS/SL		Interbedded SANDSTO	ONE and SIL	TSTONE: yellow brown to olive
C:\Pre		V									
09-12-2019											Figure 3.1

					ing, Inc	;.	LO	G OF TE	ST PIT P-2	Drilling Metr Sampling Metr Hammer We Hammer Dre	ethod SPT eight (lbs) : 140		
	Geo		s and Geo 13225 Ser Chino, C	enity Trail alifornia			Date Logged By Diameter of Drilling Con	; K f Boring : 8 mpany : C	ugust 27, 2019 BY " cal Pac imited Access				
			Project:	8273-06									
	Depth in Feet	Sample	Field Moisture % Dry Weight	Dry Density Ib./cubic ft.	Relative Compaction	Water Level	nscs	GRAPHIC	Sample Type Ring Bulk	PEOOR	Water Levels ▼ Groundwater Encountered ▼ Seepage Encountered		
	De	Sa	Fie %	ე / მ	Re	Wa	Sn	<u>8</u>		DESCR	RIPTION		
	25					•	SS/SL			YORBA I	MEMBER PUENTE FORMATION		
	50		4						installed	20 feet. 3 incl	h perforated pipe and gravel feet; Static water level measured		
- RDS, Serenity Trail P-2.2.bor	35-												
09-12-2019 C:\Program Files (x86)\mtech2014\temp\Boring Logs 2002 Editon\8273-06 - RDS, Serenity Trall P-2.2.bor	40-												
ogram Files (x86)/mtech2014/tem	50-												
09-12-2019 C:\Pro											Figure 3.2		

				gineeri alifornia) .	LOG OF TEST PIT P-3			Drilling Meth Sampling M Hammer We Hammer Dr	lethod : eight (lbs) :	Hollow Stem SPT 140 30			
	Geo		13225 Ser Chino, C	alifornia	ingineers		Date Logged By Diameter of Drilling Con Drilling Rig	Boring : 8'							
-			Project:	3273-06					Sample Type		Water Le	ovels .			
	Depth in Feet	Sample	Field Moisture % Dry Weight	Dry Density lb./cubic ft.	Relative Compaction	Water Level	nscs	GRAPHIC	Ring Bulk	DESCE	▼ Grou	undwater Encountered page Encountered			
		SS	i %	고 교	<u> </u>	8	ž	5		DESCR	RIPTION				
	5-						CL		Interbedded SANDSTO grained SANDSTONE interbeds, moderately in	DNE and SIL with light oliv	TSTONE:	ALLUVIUM yellow brown, fine			
Editon/82/3-06 - RDS, Serenity Irali P-3.1 por	10-						SS/SL								
09-12-2019 C: Program Files (x86)/mtechzu14/tempilsoring Logs 2002 Editon/82/3-05 - KDS, Sereniry Trail P-3.1.501	20-						SL		20' more Sandy @25' hard, less Sandy		ly hard, dar	mp to slightly moist			
09-12-2019 C:\Pre		ı									Figur	e 4.1			

1		Geo-En Irvine, C				LO	G OF TE	ST PIT P-3	Drilling Meth Sampling M Hammer W Hammer Dr	lethod SPT eight (lbs) 140			
G	eologis	13225 Ser Chino, C	enity Trail alifornia	Engineers		Date Logged By Diameter of Drilling Con Drilling Rig	: K FBoring : 8' npany : C						
-	T	Project:	8273-06					Sample Type		Water Levels .			
Depth in Feet	əldi	Field Moisture % Dry Weight	Dry Density lb./cubic ft.	Relative Compaction	Water Level	S.	GRAPHIC	Ring Bulk		▼ Groundwater Encountered ▼ Seepage Encountered			
_	Sample	Field % D	Dry lb./c	Rela	Wat	nscs	GR4		DESCR	RIPTION			
35 35 35 35 36 35 35 35 35 35 35 35 35 35 35 35 35 35						SS/SL		@30' more Clayey, mo	YORBA	MEMBER PUENTE FORMATION			
40 45 50 40 100 2 500 2 500 100 100 100 100 100 100 100 100 100	-							Bottom of Test Pit at 4 Notes. 1. 3 inch perforated pit 2. No groundwater end	oe and grave	el installed			
	-												
45	1												
T C C C C C C C C C C C C C C C C C C C													
anni (oox													
	1												
50													
2013													
21-60										Figure 4.2			

		Geo-En Irvine, C) .	LO	G OF T	EST PIT P-4		ethod SPT eight (lbs) 140
Geo		s and Geo 13225 Ser Chino, C	enity Trail alifornia			Date : August 28, 2019 Logged By : KBY Diameter of Boring : 8" Drilling Company : Cal Pac Drilling Rig : Limited Access			Hammer Dr	op (in) = 30
Depth in Feet	Sample	Field Moisture S Dry Weight	Dry Density	Relative Compaction	Water Level	nscs	GRAPHIC	Sample Type Ring Bulk	DESCR	Water Levels ▼ Groundwater Encountered ▼ Seepage Encountered
5-		Щ 8		N=13		CL			rown, slightly	r moist, soft to medium stiff FI brown, slightly moist, hard
10-						SS		@10' more Silty with S		
20 –						SL		SILTSTONE: olive graded by the state of the	y, moderatel	y hard, moist
										Figure 5.1

			gineeri alifornia technical E		- 1	LO	G OF TE	ST PIT P-4	Drilling Meth Sampling M Hammer We Hammer Dr	ethod eight (lbs)	: Hollow Stem : SPT : 140 : 30
Get		13225 Ser Chino, C	enity Trail alifornia	-riginiee is		Date Logged By Diameter of Drilling Con Drilling Rig	: K Boring : 8 npany : C			,	
		Project:	8273-06								
Depth in Feet	Sample	Field Moisture % Dry Weight	Dry Density lb./cubic ft.	Relative Compaction	Water Level	nscs	GRAPHIC	Sample Type Ring Bulk	DESCR	_▽ Se	oundwater Encountered eepage Encountered
30-						SS/SL		@35' water encountered	YORBA N	ЛЕМВЕR	PUENTE FORMATION
45								Notes.	25 feet; Pipe	and grav	vel installed down to 25'
										Fia	ure 5.2

			gineeri alifornia		.	LO	G OF TE	ST PIT P-5	Drilling Meth Sampling M Hammer Wo	ethod : SPT eight (lbs) ; 140		
Ge		13225 Ser Chino, C		Engineers		Date : August 28, 2019 Logged By : KBY Diameter of Boring : 8" Drilling Company : Cal Pac Drilling Rig : Limited Access			019			
-		Project:	8273-06					Sample Type		Water Levels		
Depth in Feet	əldı	Field Moisture % Dry Weight	Dry Density Ib./cubic ft.	Relative Compaction	Water Level	ő	GRAPHIC	Ring Bulk		 ▼ Groundwater Encountered ▼ Seepage Encountered 		
Dep	Sample	Field % D	Dry lb./c	Rela	Wat	nscs	GR/		DESCR	RIPTION		
5-				N=10		CL		stiff		own, slightly moist, soft to medium FILL sist, medium stiff to stiff		
10 - 40-5, Serenity Itali F-3, Loor				N=24		CL		Only OLAT. dank blown	i, Siightiy IIIO	ALLUVIUM		
75-72-7019 C:N-rogram Files (xdb.)/mtech2014/temphBoring Logs 2002 Edition/82/3-0b - RUS, 199-12-2019 C:N-rogram Files (xdb.)/mtech2014/temphBoring Logs 2002 Edition/82/3-0b - RUS, 199-12-2019 C:N-rogram Files (xdb.)/mtech2014/temphBoring Logs 2002 Edition/82/3-0b - RUS, 199-12-2019 C:N-rogram Files (xdb.)/mtech2014/temphBoring Logs 2002 Edition/82/3-0b - RUS, 199-12-2019 C:N-rogram Files (xdb.)/mtech2014/temphBoring Logs 2002 Edition/82/3-0b - RUS, 199-12-2019 C:N-rogram Files (xdb.)/mtech2014/temphBoring Logs 2002 Edition/82/3-0b - RUS, 199-12-2019 C:N-rogram Files (xdb.)/mtech2014/temphBoring Logs 2002 Edition/82/3-0b - RUS, 199-12-2019 C:N-rogram Files (xdb.)/mtech2014/temphBoring C:N-rogram Files (N=20		SL		Interbedded SANSTOI SANDSTONE with oliv	NE and SILT	STONE: yellow brown, fine grained, STONE interbeds		
09-12-2019 C:NProj								j		Figure 6.1		

				gineeri alifornia) ,	LOG OF TEST PIT P-5				ethod SPT eight (lbs) : 140		
	Geo		13225 Ser Chino, C	alifornia	Engineers		Date Logged By Diameter of Drilling Con	K f Boring : 8' npany : C		Hammer Drop (in) 30			
	- 1	- 1	Project:	8273-06							I		
	Depth in Feet	Sample	Field Moisture % Dry Weight	Dry Density lb./cubic ft.	Relative Compaction	Water Level	nscs	GRAPHIC	Sample Type Ring Bulk	DESCE	Water Levels ▼ Groundwater Encountered ▼ Seepage Encountered		
		လိ	<u>щ</u> %	고요	_ &_	>	ž	<u> </u>		DESCR	AIF I ION		
	30-						SS/SL		@35' water encounter	ed YORBA	MEMBER PUENTE FORMATION		
DS, Serenity Trail P-5.2 bor	35-							,,,,	Bottom of Test Pit at 3 Notes. 1. Boring backfilled to 2. Groundwater encou	25 feet; Pipe	e and gravel installed down to 25' feet		
J Logs 2002 Editon/82/3-06 - R	40 —												
09-12-2019 C:/Program Files (x86)\mtech2014\temp\Boring Logs 2002 Editon\8273-06 - RDS, Serenity Trail P-5.2 bor	45-												
Prograi	50-												
09-12-2019 C:\											Figure 6.2		

2.6 The percolation rates were calculated based on the final drop reading. The unfactored rates, in gallons/ft²/day are provided in the following table:

P-2	P-3	P-4	P-5
31.3	6.25	26.4	2.6

3. **CONCLUSIONS**

It is our opinion that the tested area is suitable to be used as a sewage disposal system. The percolation rates provided above may be used with an appropriate factor of safety to design the number of seepage pits for the planning purposes. A final detailed percolation study based on the county of San Bernardino will be required.

4. **CLOSURE**

- The information provided in the report, to the best of our knowledge, is true. We a) take the overall responsibility of preparing this report.
- Soils and bedrock over an area show variations in geological structure, type, b) strength and other properties from what can be observed, sampled and tested from specimens extracted form necessarily limited exploratory borings. Therefore, there are natural limitations inherent in making geologic and soil engineering studies and analyses. Our findings, interpretations, analyses and recommendations are based on observation, laboratory data and our professional experience; and the projections we make are professional judgments conforming to the usual standards of the profession. No other warranty is herein expressed or implied.
- In the event that during construction, conditions are exposed, which are c) significantly different from those described in this report, they should be brought to the attention of the Geotechnical Engineer.

The opportunity to be of service is sincerely appreciated. If you have any questions or if we can be of further assistance, please call.

> MOHAN B. **UPASANI**

Exp. Date 03/31/2

Very truly yours,

GLOBAL GEO-ENGINEERING, INC. REGISTERE.

Mohan B. Upasani

Principal Geotechnical Engineer

RGE 2301

(Exp. March 31, 2021)

MBU/KBY: fdg

RDS Partners, Inc. September 12, 2019 Project 8273-06 Page 4

Enclosures:

Terms and Conditions Location Map Log of Percolation Test Borings Boring Location Plan

- Figure 1Figures 2 through 6Plate 1

RDS Partners, Inc. September 12, 2019 Project 8273-06 Page 5

TERMS AND CONDITIONS

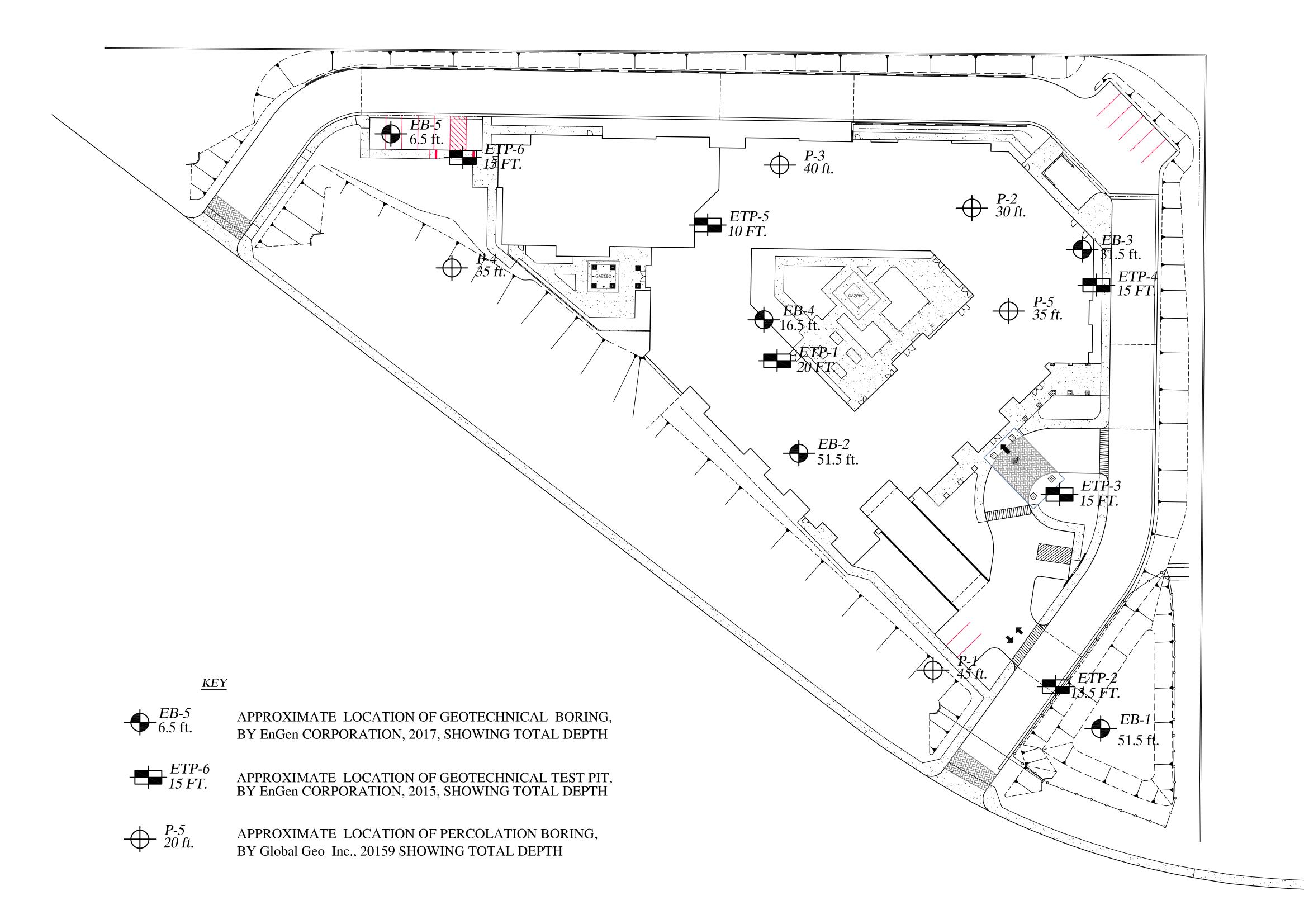
Consultant shall serve Client by providing professional counsel and technical advice regarding subsurface conditions consistent with the scope of services agreed-to between the parties. Consultant will use his professional judgment and will perform his services using that degree of care and skill ordinarily exercised under similar circumstances, by reputable foundation engineers and/or engineering geologists practicing in this or similar localities.

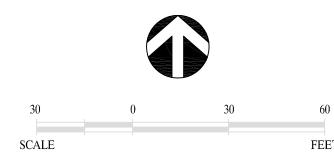
- In assisting Client, the Consultant may include or rely on information and drawings prepared by others for the purpose of clarification, reference or bidding, however, by including the same, the Consultant assumes no responsibility for the information shown thereon and Client agrees that Consultant is not responsible for any defects in its services that result from reliance on the information and drawings prepared by others. Consultant shall not be liable for any incorrect advice; judgment or decision based on any inaccurate information furnished by the Client or any third party, and Client will indemnify Consultant against claims, demands, or liability arising out of, or contribute to, by such information.
- Unless otherwise negotiated in writing, Client agrees to limit any and all liability, claim for damages, cost of defense, or expenses to be levied against Consultant on account of design defect, error, omission, or professional negligence to a sum not to exceed ten thousand dollars or charged fees whichever is less. Further, Client agrees to notify any construction contractor or subcontractor who may perform work in connection with any design, report, or study prepared by Consultant of such limitation of liability of design defects, errors, omissions, or professional negligence, and require as a condition precedent to their performing the work a like limitation of liability on their part as against the Consultant. In the event the Client fails to obtain a like limitation of liability provision as to design defects, errors, omissions or professional negligence, any liability of the Client and Consultant to such contractor or subcontractor arising out of a negligence shall be allocated between Client and Consultant in such a manner that the aggregate liability of Consultant for such design defects to all parties, including the Client shall not exceed ten thousand dollars or charged fees whichever is less. No warranty, expressed or implied of merchantability or fitness, is made or intended in connection with the work to be performed by Consultant or by the proposal for consulting or other services or by the furnishing of oral or written reports or findings made by Consultant.
- The Client agrees, to the fullest extent permitted by law, to indemnify, defend and hold harmless the Consultant, its officers, directors, employees, agents and subconsultants from and against all claims, damages, liabilities or costs, including reasonable attorney's fees and defense costs, of any nature whatsoever arising from or in connection with the Project to the extent that said claims, damages, liabilities or costs arise out of the work, services, or conduct of Client or Client's contractors, subconsultants, or other third party not under Consultant's control. Client further agrees that the duty to defend set forth herein arises immediately and is not contingent on a finding of fault against Client or Client's contractors, subconsultants, or other third parties. Client shall not be obligated under this provision to indemnify Consultant for Consultant's sole negligence or willful misconduct.
- Client shall grant free access to the site for all necessary equipment and personnel and Client shall notify any and all possessors of the project site that Client has granted Consultant free access to the project site at no charge to Consultant unless expressly agreed to otherwise in writing.
- If Client is not the property owner for the subject Project, Client agrees that it will notify the property owner of the terms of this agreement and obtain said property owner's approval to the terms and conditions herein. Should Client fail to obtain the property owner's agreement as required herein, Client agrees to be solely responsible to Consultant for all damages, liabilities, costs, including litigation fees and costs, arising from such failure that exceed that limitation of Consultant's liability herein.
- Client shall locate for Consultant and shall assume responsibility for the accuracy of his representations as to the locations of all underground utilities and installations. Consultant will not be responsible for damage to any such utilities or installation not so located.
- Client and Consultant agree to waive claims against each other for consequential damages arising out of or relating to this agreement. Neither party to this
 agreement shall assign the contract without the express, written consent of the other party.
- Consultant agrees to cover all open test holes and place a cover to carry a 200-pound load on each hole prior to leaving project site unattended. Consultant agrees that all test holes will be backfilled upon completion of the job. However, Client may request test holes to remain open after completion of Consultants work. In the event Client agrees to pay for all costs associated with covering and backfilling said test holes at a later date, and Client shall indemnify, defend and hold harmless Consultant for all claims, demands and liabilities arising from his request, except for the sole negligence of the Consultant, to the extent permitted by law.
- Consultant shall not be responsible for the general safety on the job or for the work of Client, other contractors and third parties.
- Consultant shall be excused for any delay in completion of the contract caused by acts of God, acts of the Client or Client's agent and/or contractors, inclement weather, labor trouble, acts of public utilities, public bodies, or inspectors, extra work, failure of Client to make payments promptly, or other contingencies unforeseen by Consultant and beyond reasonable control of the Consultant.
- In the event that either party desires to terminate this contract prior to completion of the project, written notification of such intention to terminate must be tendered to the other party. In the event Client notifies Consultant of such intention to terminate Consultant's services prior to completion of the contract, Consultant reserves the right to complete such analysis and records as are necessary to place files in order, to dispose of samples, put equipment in order, and (where considered necessary to protect his professional reputation) to complete a report on the work performed to date. In the event that Consultant incurs cost in Client's termination of this Agreement, a termination charge to cover such cost shall be paid by Client.
- If the Client is a corporation, the individual or individuals who sign or initial this Contract, on behalf of the Client, guarantee that Client will perform its duties under this Contract. The individual or individuals so signing or initialing this Contract warrant that they are duly authorized agents of the Client.
- Any notice required or permitted under this Contract may be given by ordinary mail at the address contained in this Contract, but such address may be changed by written notice given by one party to the other from time to time. Notice shall be deemed received in the ordinary course of the mail. This agreement shall be deemed to have been entered into the County of Orange, State of California.

LIMITATIONS

Our findings, interpretations, analyses, and recommendations are professional opinions, prepared and presented in accordance with generally accepted professional practices and are based on observation, laboratory data and our professional experience. Consultant does not assume responsibility for the proper execution of the work by others by undertaking the services being provided to Client under this agreement and shall in no way be responsible for the deficiencies or defects in the work performed by others not under Consultant's direct control. No other warranty herein is expressed or implied.

BORING AND TEST PIT LOCATION PLAN





BORING AND TEST PIT LOCATION PLAN

13225 SERENITY TRAIL CHINO, CALIFORNIA

GLOBAL GEO-ENGINEERING, INC

PROJECT NO.: 8273-06 DATE: SEPTEMBER 2019 PLATE NO.: 1